

Figure 1. Line drawing of *Eriogonum robustum* by Peggy Duke (from Mozingo and Williams, 1980).




Figure 2. Line drawing of *Eriogonum lobbii* by Marion M. Steinbach (from Fauver and Steinbach, 1992).



Figure 3. *Eriogonum robustum* at site 50, in full flower on 10 June 1994. All photographs by James D. Morefield. See Appendix 1 tables for site descriptions.



Figure 4. Close-up of *Eriogonum robustum* in bud and early flower at site 35 on 26 May 1994.



Figure 5. Butterfly visiting flowers of *Eriogonum robustum* at site 50 on 10 June 1994.



Figure 6. *Eriogonum robustum* habitat at site 50 showing damage from off-road vehicle activity on 10 June 1994. View to the east-southeast toward Sun Valley, with site 47 in the middle ground and site 46 in the background.




Figure 7. Close-up of off-road vehicle damage in *Eriogonum robustum* habitat at site 50 on 10 June 1994. View to the west-northwest, Peavine Mountain at left.



Figure 8. *Eriogonum robustum* in bud and early flower, in litter of *Pinus ponderosa* at site 35 on 26 May 1994.



Figure 9. *Eriogonum robustum* habitat in good condition at site 109 on 1 June 1994.




Figure 10. *Eriogonum robustum* with flowering stems clipped, possibly by an herbivore, at site 50 on 10 June 1994.




Figure 11. *Eriogonum lobbii* on decomposed granite at 10,800 feet elevation on Boundary Peak, White Mountains, Esmeralda Co., Nevada, on 21 July 1993.



Figure 12. *Eriogonum lobbii* flowers, same location as Figure 11.