

Figure 1. Line drawing of *Polyctenium williamsiae* by Jeanne R. Janish (from Rollins 1993).

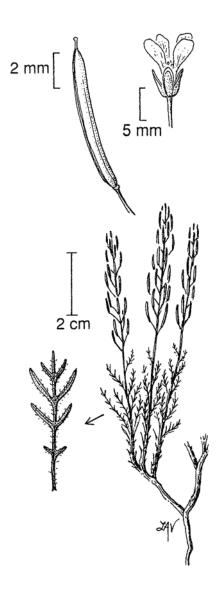


Figure 2. Line drawing of *Polyctenium fremontii* by Linda A. Vorobik (from Hickman 1993).



Figure 3. *Polyctenium williamsiae* in flower at site 01 on 6 June 1995. All photographs by Robert F. Holland except where noted. See Appendix 1 Table 1 for site descriptions.




Figure 4. *Polyctenium williamsiae* in fruit at site 03 on 3 July 1992. Photograph by James D. Morefield



Figure 5. *Polyctenium williamsiae* in late fruit at site 14 on 22 July 1994.



Figure 6. *Polyctenium williamsiae* site 06 showing livestock use and damage from offroad vehicle activity on 26 May 1994. View to the east toward the Virginia Range from the road summit above site 01. Photograph by James D. Morefield.



Figure 7. *Polyctenium williamsiae* habitat with density plot at site 07 on 18 May 1996.



Figure 8. *Polyctenium williamsiae* habitat at site 08 on 22 June 1995.



Figure 9. *Polyctenium williamsiae* site 12 on 21 July 1994.



Figure 10. *Polyctenium williamsiae* site 21 (right) and unoccupied site U17 (left) on 9 August 1995. View to the east toward the Wassuk Range and Mount Grant from the east shoulder of Bald Mountain.




Figure 11. Polyctenium williamsiae habitat at site 22 on 9 August 1995.

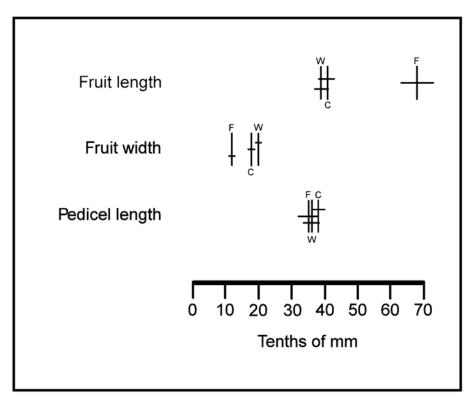


Figure 12. Means (vertical lines) and associated 95% confidence intervals (horizontal bars) of three variables in fruit dimensions. C: specimens from *Polyctenium fremontii* var. *confertum* type localities; F: specimens of *P. fremontii* var. *fremontii*; W: specimens from *P. williamsiae* type locality.

Appendix 2, page 7